



DRONES I IOT I GIS I AI

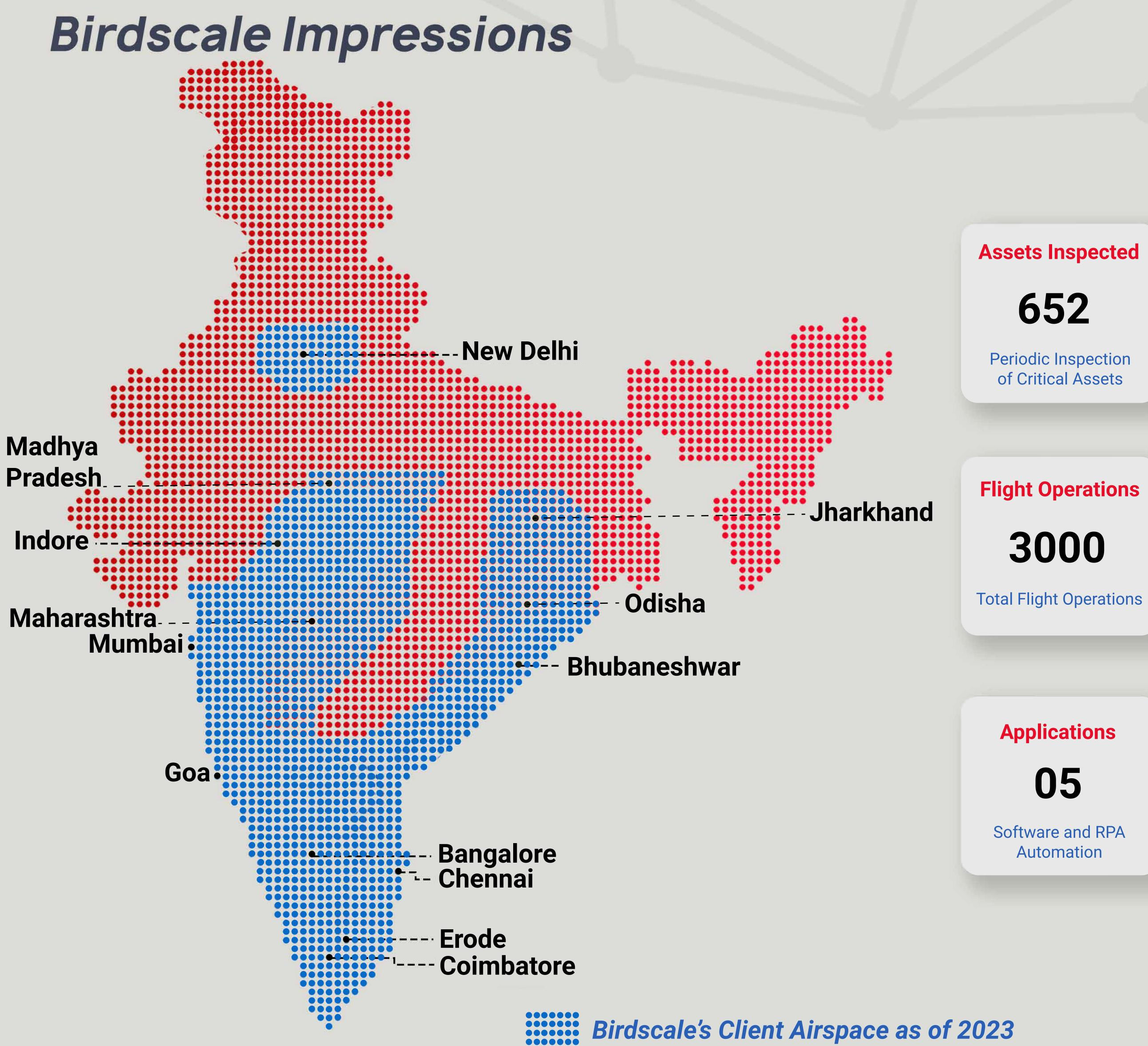
DEPLOYING FUTURE

About us

We are Birdscale, an UAV technology company driven by in-house, proprietary AI and ML to carry out remote sensing operations in a fast & cost-effective way. We are driven by innovations in commercial drone operations, image processing software and pilot management systems. With an indigenously developed Remote monitoring systems and proven infrastructure for unmanned aerial services – we are deploying future. We were founded in 2020







Assets Inspected

of Critical Assets

Mapping

15L

Acres Mapped

Drone Fleet

28

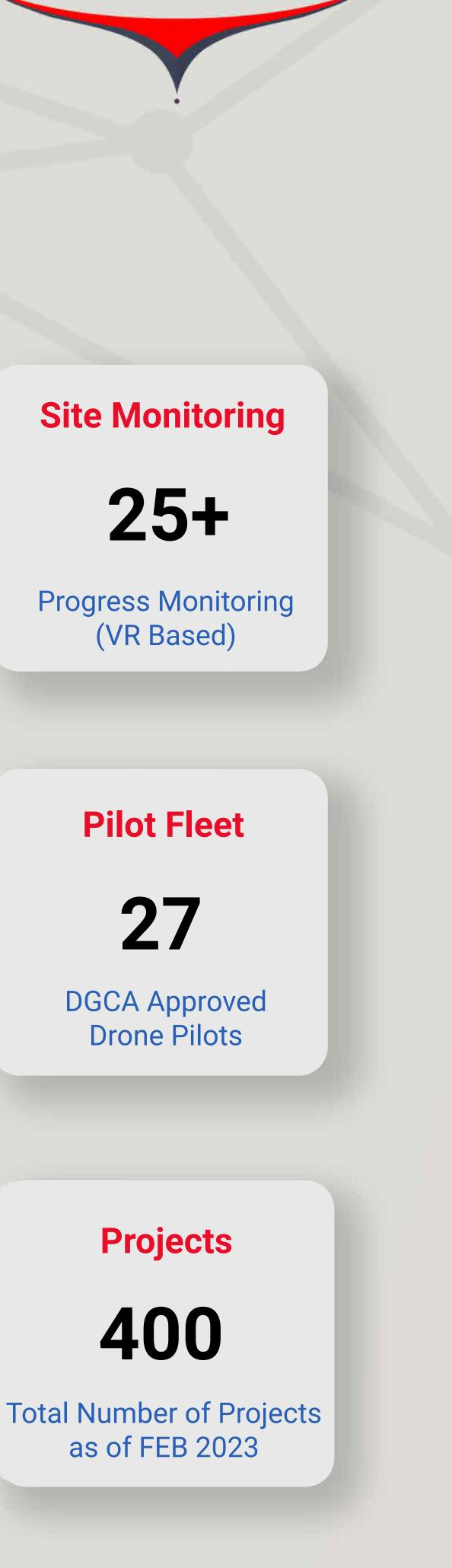
Multirotters and Fixed Wings

Automation

Crew



NexGen Engineers



Our Services





INFRASTRUCTURE








CONSTRUCTIONS



ENVIRONMENT



R&D



DELIVERY



AGRICULTURE






EMERGENCY



MARITIME



Proven Technology



Integrated Full Stack Managed Services

Al driven **Drone Solution**

Key enabler 1

- Increased accuracy
- Faster deliveries
- Enhanced optimization

Already operational

- Accelerated processing
- Defect detection and marking

Key enabler 2

- From hardware to data acquisition to infrastructure (cloud) to platform and analytics in one integrated optimized system
- Enabling immediate deployment and instant returns to our enterprise clients



Integrated analytics and delivery platform

India's Fastest Mapping Company.

- Integrated data capture and delivery, analytics, dashboard and intervention in one platform
- Integration with RPA
- Remotely Controlled System

Proven DaaS Methodology and scalability



DaaS Platform

 Matured Daas platform and system Proven scalability in 4 short years Many strategic partnerships and collaborations Aggressive expansion strategy

- Many proven use cases -Faster, Better, Cheaper!
- Cost savings (5-50% or more)
- Faster by 400% or more
- Driving digital transformations for
- Utility and power
- Renewable energy
- Telecommunications
- Constructions
- Agriculture



The cases and our solutions

Failures in complex data acquisition and wrong budgeting due to manual methods

Delays and non-compliance in large construction projects



GEOSPATIAL AND GIS SOLUTIONS

EFFICIENT MANAGEMENT OF CONSTRUCTION

With embedded Al-powered drone fleet and Machine Learning, we provide an end-to-end integrated business solution to drive digital transformations.

With enhanced situational awareness and project management dashboard, we help avoid expensive mistakes owing to non-compliance.



Ineffective Infrastructure Monitoring by stationary systems

SECURITY AND SURVEILLANCE ISSUES

With Automated Security and Surveillance services, integrated aerial and loT ground sensors we meet cost and delivery objectives.

Inefficient Agriculture, **Forest and** Wildlife Management

Time-consuming and expensive monitoring of critical Infrastructure assets

EFFECTIVE MANAGEMENT OF LARGE PLANTATIONS

With NDVI analysis, Spraying & Security-Tracking – we aid in improving Immediate Yield and productivity.

CRITICAL INFRASTRUCTURE ASSETS MANAGEMENT

With drone platforms and ready sensors for deployment we solve complex problems with our proprietary innovations in methodology.





































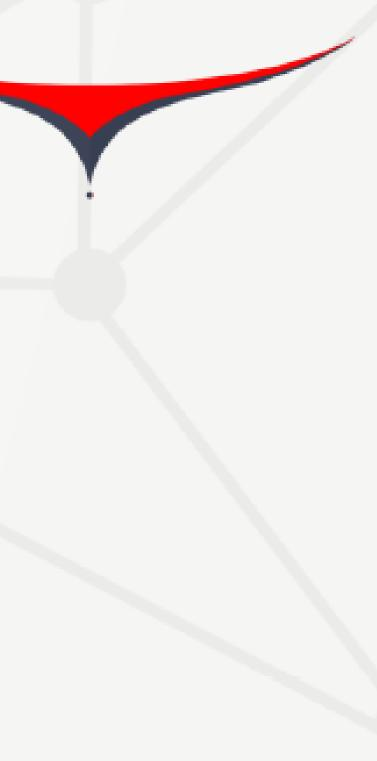












To Summarise

Birdscale is India's fastest growing UAV technology company, which offers a holistic and an integrated solution, leveraging its Artificial Intelligence (AI) and Machine Learning (ML) capabilites.

Our rich experience in handling projects of varied scale and across industry verticals ensures best-in-class service delivery, providing actionable results.

We have 400+ happy customers and we have been proud partners in driving their digital transformation journey. Think UAV Technology, Think Birdscale!

BIRDSCALE

TECHNOLOGY & SERVICES (P) LTD

Let us green the earth, restore the earth, heal the earth.

MUMBAI | CHENNAI | COIMBATORE | VANCOUVER

